

RESEARCH PROGRAM ON Forests, Trees and Agroforestry

## FTA HIGHLIGHTS OF A DECADE 2011-2021

# Trees on Farms to Improve Livelihoods and the Environment

Ten years of

forests, trees and agroforestry research in partnership for sustainable development

## About the FTA Highlights series

This publication is part of a series that highlights the main findings, results and achievements of the CGIAR Research Program on Forests, Trees and Agroforestry (FTA), from 2011 to 2021 (see full list of chapters on the last page).

FTA, the world's largest research for development partnership on forests, trees and agroforestry, started in 2011. FTA gathers partners that work across a range of projects and initiatives, organized around a set of operational priorities. Such research was funded by multiple sources: CGIAR funders through program-level funding, and funders of bilateral projects attached to the programme, undertaken by one or several of its partners. Overall this represented an effort of about 850 million USD over a decade.

The ambition of this series is, on each topic, to show the actual contributions of FTA to research and development challenges and solutions over a decade. It features the work undertaken as part of the FTA program, by the strategic partners of FTA (CIFOR-ICRAF, The Alliance of Bioversity and CIAT, CATIE, CIRAD, Tropenbos and INBAR) and/or with other international and national partners. Such work is presented indifferently in the text as work "from FTA" and/ or from the particular partner/organization that led it. Most of the references cited are from the FTA program.

This series was elaborated under the leadership of the FTA Director, overall guidance of an Editorial Committee constituted by the Management Team of FTA, support from the FTA Senior Technical Advisor, and oversight of the FTA Independent Steering Committee whose independent members acted as peer-reviewers of all the volumes in the series.

### FTA HIGHLIGHTS OF A DECADE 2011-2021 Trees on Farms to Improve Livelihoods and the Environment

© 2021 The CGIAR Research Program on Forests, Trees and Agroforestry (FTA)



Content in this publication is licensed under a Creative Commons Attribution 4.0 International (CC BY 4.0), http://creativecommons.org/licenses/by/4.0/

### DOI: 10.17528/cifor/008217

Somarriba E, López-Sampson A, Sepúlveda N, García E and Sinclair F. 2021. Trees on Farms to Improve Livelihoods and the Environment. FTA Highlights of a Decade 2011–2021 series. Highlight No. 7. Bogor, Indonesia: The CGIAR Research Program on Forests, Trees and Agroforestry (FTA).

CGIAR Research Program on Forests, Trees and Agroforestry **CIFOR** Headquarters Jalan CIFOR Situ Gede, Sindang Barang Bogor Barat 16115 Indonesia

T+62-251-8622-622 E cgiarforestsandtrees@cgiar.org

### foreststreesagroforestry.org

We would like to thank all funding partners who supported this research through their contributions to the CGIAR Fund. For a full list of the 'CGIAR Fund' funding partners please see: http://www.cgiar.org/ourfunders.

Any views expressed in this publication are those of the authors. They do not necessarily represent the views of The CGIAR Research Program on Forests, Trees and Agroforestry (FTA), the editors, the authors' institutions, the financial sponsors or the reviewers.















## FTA HIGHLIGHTS OF A DECADE 2011-2021

# Trees on Farms to Improve Livelihoods and the Environment

Lead authors: Eduardo Somarriba

**Contributing authors:** Arlene López-Sampson, Norvin Sepúlveda, Edwin García and Fergus Sinclair



## Editorial and publication team

## **Editorial Committee of the Highlights Series**

Vincent Gitz (Chairperson of the Editorial Committee), Michael Allen Brady, René Boot, Marlène Elias, Ramni H. Jamnadass, Christopher Kettle, Yanxia Li, Christopher Martius, Alexandre Meybeck, Peter A. Minang, Fergus Sinclair, Plinio Sist and Eduardo Somarriba.

## **Independent Steering Committee of FTA**

Anne-Marie Izac (Chairperson of the ISC), René Boot, Susan Braatz, Linda Collette, Vincent Gitz, Florencia Montagnini, Richard Stanislaus Muyungi, Robert Nasi and Stephan Weise.

## **FTA Director**

Vincent Gitz

## FTA Highlights Support Team

Technical and scientific editing: Alexandre Meybeck, FTA senior technical advisor Coordination of publication process, editing and layout: Fabio Ricci, FTA communications coordinator Coordination of the peer-review process: Monika Kiczkajlo, FTA program manager Language editing and referencing: Patricia Halladay, consultant Layout and design: Dharmi Bradley, consultant

## Acknowledgements

Thanks are due to all the FTA scientists who kindly provided key relevant information and published material and useful insights, all of which facilitated the production of this publication. We are grateful to the support received throughout the 10 years covered in this report from all the FTA donors. We also thank the Trees on Farms for Biodiversity Project (TonF) (https://treesonfarmsforbiodiversity.com), and CATIE (Centro Agronómico Tropical de Investigación y Enseñanza), Costa Rica for their support.

We gratefully acknowledge Anne-Marie Izac, Florencia Montagnini and Susan Braatz for their constructive review and feedback on an earlier version of the manuscript.

The final content remains the sole responsibility of the authors.

## Table of contents

Executive summary	4
1. Introduction	6
2. Forests, TOF, TonF and agroforestry systems	9
3. TonF are a valuable resource	11
4. Realizing the potential of TonF in Honduras and Nicaragua	20
5. Conclusions and recommendations	36
References	39

## List of acronyms

AFOLU	Agriculture, Forestry and Other Land Use
CATIE	Centro Agronómico Tropical de Investigación y Enseñanza
CBD	United Nations Convention on Biological Diversity
CIRAD	French Agricultural Research Centre for International Development
DIBIO	Direccion General de Biodiversidad/Biodiversity Directorate of
	the Ministry of Environment and Natural Resources
GHG	Greenhouse gas
ICF	Instituto Nacional de Conservación y Desarrollo Forestal/National
	Institute for Conservation and Forest Development,
	Protected Areas, and Wildlife
LULUCF	Land use, land-use change, and forestry
MNGS	Mesa Nacional de Ganadería Sostenible /National Platform for
	Sustainable Livestock
MRV	Monitoring, Reporting and Verification
NAMA	Nationally Appropriate Mitigation Action
NBSAP	National Biodiversity Strategies and Action Plan
NDC	Nationally Determined Contribution
RPAS	Remotely piloted aircraft system
SIGMOF	Sistema de Información para la Gestión y Monitoreo
	Forestal/National information system on forests and tree resources
TOF	Trees outside forests
TonF	Trees on farms




## **Executive summary**

Trees are found in forests and outside the forest. Trees outside the forest are located in urban areas, on farms, and in natural plant formations that do not conform to the definition of forest (e.g. those in arid environments that do not meet minimum tree cover thresholds). Trees on farms (TonF) are dispersed in pastures or crop fields, in linear features (live fences, windbreaks, farm boundaries and internal divisions, on the sides of roads and watercourses), in patches or in regular plantation arrangements, solitary or in groups, with regular or variable density. Numerous studies have documented the abundance and importance of TonF to farmers' livelihoods and to the environment. However, TonF are: 1) "invisible" to and absent from the legal/ institutional/policy/value chains/education/rural extension frameworks of most countries; and 2) suboptimally designed and managed. These factors prevent farmers, the private sector, and governments from fully realizing the potential of trees on farms.

This publication shows how the advances achieved by the joint work of FTA and the Trees on Farms for Biodiversity project in Nicaragua and Honduras were used to: 1) increase the visibility of trees in live fences on cattle ranches in the Honduran national information system on forest resources, and in both national reporting systems and sectoral development programmes for the cattle ranching sector; and 2) develop the knowledge and science-based tools needed to improve the design and management of trees in the shade canopy of agroforestry systems for cocoa and coffee. Increasing the visibility of trees on farms, and mainstreaming them in public policies and development initiatives, require that salient, science-based knowledge be generated, shared



and thoroughly discussed with key personnel in public institutions (Ministries of Environment, Forestry, and Agriculture) and private-sector organizations (sectoral governance platforms, financial institutions, etc.), and included in educational (national universities, extension service, and farmer field schools) and reporting systems.



5



## **1. Introduction**

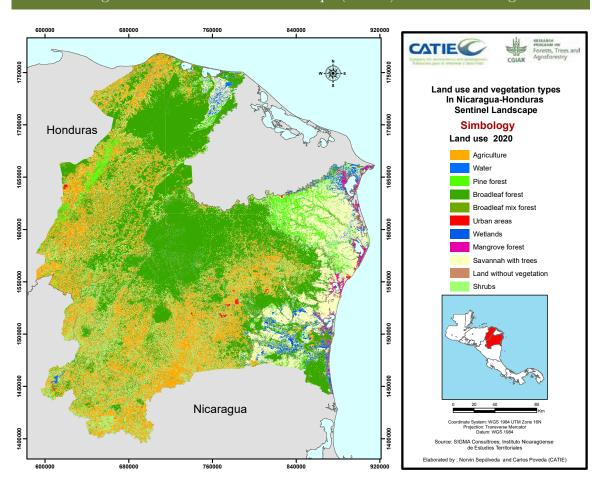
In 2012, CGIAR's Research Program on Forest, Trees and Agroforestry (FTA) established a network of Sentinel Landscapes (SLs).<sup>1</sup> The goal was to conduct long-term research using standardized methodologies in order to understand (and improve) the temporal and spatial dynamics of land use, trees and forests in selected areas. The SL initiative included eight observatory landscapes around the globe that represented widely different biophysical and socioeconomic contexts. The SL initiative spanned 10 years, from 2012 to 2021.

Four central research questions were addressed in each SL, using standardized methodologies and datasets:

- 1. What drivers and processes determine/influence the presence of trees and forests in the landscape and on farms?
- 2. What is the magnitude of forests and TonF stocks and of their rate of change in the landscape?
- 3. What are the consequences to the provision of ecosystem services from changes in forests and TonF stocks in the landscapes and on farms?
- 4. What new concepts and models are needed to optimize the presence of forests and TonF in the landscape and on farms, and to secure the sustainable provision of ecosystem services?

<sup>&</sup>lt;sup>1</sup> https://doi.org/10.17528/CIFOR/DATA.00021.

The Nicaragua-Honduras Sentinel Landscape (NHSL) is a mosaic of forests, agricultural land, cattle ranches and crop fields covering  $68,000 \text{ km}^2$ , including two biosphere reserves and 13 protected areas (Figure 1). This landscape contains the largest remaining primary forests in Central America. Four study sites (each 10 km × 10 km), representing a forest transition curve from the forest frontier to intensive agriculture, were chosen for detailed studies. A summary of the information generated in the NHSL is available, including studies on land use, communities and households, farming systems, tree inventories on farms, and governance and management of protected landscapes, as well as more specialized, in-depth studies on sectors such as cocoa and coffee (Sepúlveda et al. 2020).



The Nicaragua-Honduras Sentinel Landscape (NHSL): land use and vegetation

Figure 1. The Nicaragua-Honduras Sentinel Landscape (NHSL): land use and vegetation.

This publication shows that forests, trees outside the forest (TOF), trees on farms (TonF), and agroforestry systems are part of the same continuum. Sometimes this is a zero-sum situation, with deforestation increasing the presence of both TOF and TonF. Research shows (Somarriba et al. 2017) that TonF are ubiquitous and very important for livelihoods and the environment, but are "invisible" in the sense that they are absent from the legal, institutional, policy and education frameworks of most countries.

The results and knowledge presented in this publication combine outputs from the work directly supported by FTA, complemented by results from related work in the Trees on Farms for Biodiversity project (TonF), and from other projects of Centro Agronómico Tropical de Investigación y Enseñanza (CATIE) and French Agricultural Research Centre for International Development (CIRAD) located in the NHSL. The TonF project was designed under the framework of FTA's Sentinel Landscapes initiative. Both CATIE and CIRAD are members of the consortia of both the FTA and TonF initiatives. The knowledge generated by these partners is accompanied by current scientific information published by other authors working on the same themes in other geographies.



Trees are found in forests and outside the forest (Figure 2). Trees outside the forest (TOF) are located in urban areas, on farms, and in natural plant formations (e.g. those in arid environments) that do not conform to the definition of forest (de Foresta et al. 2013). The assessment and monitoring of TOF has significantly increased in the last decades (Baffetta et al. 2011; de Foresta 2017; Liknes et al. 2010; Wani et al. 2020). TOF are increasingly being included in national forest and landscape inventory systems (Schnell et al. 2015b; see Schnell 2015a for the contribution of TOF to national tree biomass and carbon stocks on three continents). The use of high-resolution satellite imagery and remote sensing, coupled with automated post-processing techniques, has improved the ability to map TOF at a large scale (Bolyn et al. 2019; Yadav 2019; Kattenborn et al. 2021). For example, a recently published study in *Nature* (Brandt et al. 2020) mapped all trees (>3 m<sup>2</sup> crown size) in an area in Africa covering 1.3 million km<sup>2</sup> using machine learning applied to high-resolution (<1 m) satellite imagery. Similarly, in Haryana State, India, very-high-resolution satellite imagery data was used to map TOF resources in a complex landscape (Kumar et al. 2021). More work is needed to harmonize and standardize definitions, methods and approaches across countries and forest institutions.

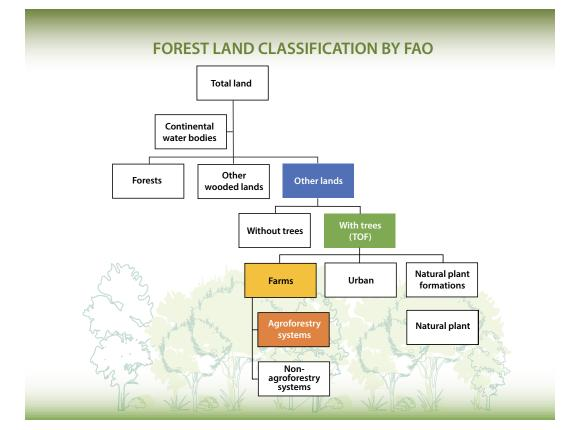


Figure 2. Forest land classification by FAO



## **3.TonF are a valuable resource**

## 3.1 TonF for livelihoods

Trees on farms (TonF) are ubiquitous, contributing to the well-being of more than one billion people (Agrawal *et al.* 2013). In Central America, for instance, 54% of agricultural land has up to 30% tree cover (Zomer *et al.* 2009, 2014). TonF are dispersed in pastures and crop fields, in linear features (live fences, windbreaks, farm boundaries and internal divisions), on the sides of roads and watercourses (Chacón and Harvey 2008), in patches or in regular plantation arrangements, solitary or in groups, with regular or variable population density. Trees on farms are the result of three processes: (1) retention of residual trees from the original natural forest (Harvey and Haber 1998); (2) selection (and protection) of valuable trees from natural regeneration (Pinoargote *et al.* 2016; Somarriba 2011); and (3) active planting of selected species at specific locations on farms (Somarriba and Beer 2010; Somarriba et al. 2016).

Farmers retain, recruit or plant trees on farms because they are useful. TonF contribute to food and nutritional security (Almendarez et al. 2013; Saenz-Tijerino 2012; Thapa et al. 2021); generate income (Cerda et al. 2014); and provide ecosystem services as well as aesthetic and cultural benefits. In Latin America, half of the rural population use TonF for subsistence and income (Dewees 2013). For instance, shade trees in cocoa plantations provide energy, vitamins and micronutrients that improve family nutrition (Figure 3) and help families to avoid seasonal food shortages (Somarriba et al. 2017).

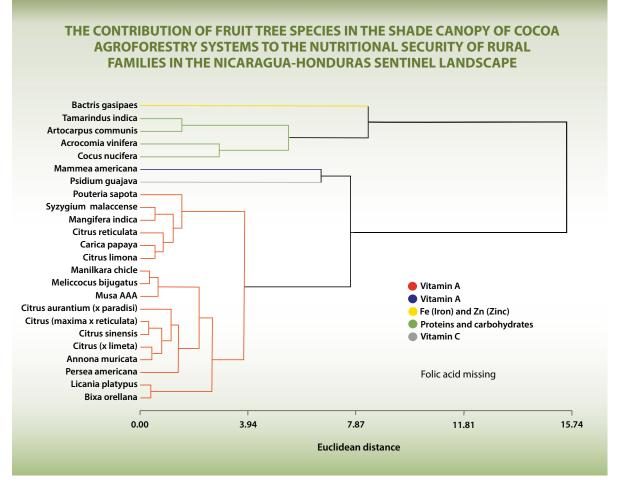


Figure 3. The contribution of fruit tree species in the shade canopy of cocoa agroforestry systems to the nutritional security of rural families in the Nicaragua-Honduras Sentinel Landscape (NHSL), Waslala, Nicaragua.

Adapted from Sáenz-Tijerino 2012

Shade canopy trees contribute 30% or more of the value of all the goods (cocoa, coffee, fruits, timber, firewood, posts, etc.) produced by a cocoa/coffee agroforestry plantation (Pinoargote et al. 2016; Cerda et al. 2014; Jezeer et al. 2017, 2018). The relative contribution of trees to farmers' livelihood depends on the design of the agroforestry system (Figure 4). Evidence supports the benefits of the intermediate-density hypothesis put forward by researchers in cocoa and whole farming systems in Africa (Ilstedt et al. 2016; Ruf 2011). According to those authors, optimal agroforestry production is achieved in agroforestry systems that are neither too simple nor too complex in terms of botanical composition, plant density, and vertical and horizontal spatial complexity.

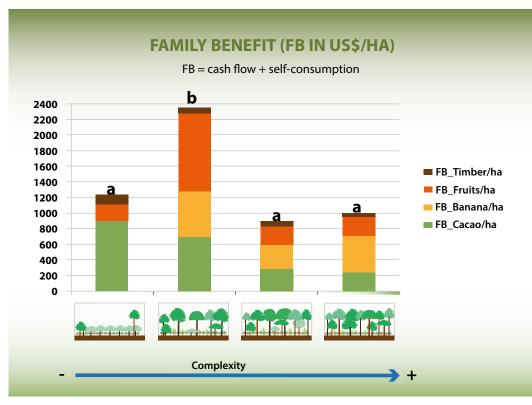


Figure 4. Family benefit (FB) from cocoa agroforestry systems with different shade canopy complexity in Central America

Note: Adapted from Cerda et al. 2014; columns with different letters are statistically different



TonF are a common feature in the Nicaragua-Honduras Sentinel Landscape (Figure 5). A complete inventory of trees (dbh>10 cm) on 781 ha of farmland in two sites (El Tuma-La Dalia and Waslala municipalities, Nicaragua) found 220 tree species and variable densities, depending on land use (Figure 6). Species richness also varied with land use, with a total 197 species in coffee plantations, 189 species in pastures, 169 species in cacao plantations, 152 species in homegardens, and 138 species in maize and bean crop cocoa agroforestry in Turrialba, Costa Rica. fields (Amores Contreras 2015). Botanical composition also varied according to land use. For instance, most fruit tree species were found in homegardens, and naturally regenerated timber species were prominent in cocoa plantations (Somarriba et al. 2017).



Figure 5. Trees on farms in the Nicaragua-Honduras Sentinel Landscape (NHSL), El Guabo, Waslala municipality, Nicaragua



Figure 6. Average tree density by land use in farms in the El Tuma–La Dalia and Waslala municipalities, Nicaragua-Honduras Sentinel Landscape (NHSL), Nicaragua

Adapted from Amores Contreras 2015; Somarriba et al. 2017

Trees reduce the financial vulnerability of rural families. For instance, standing timber, worth USD 4,910–7,473 per ha, is an asset that can help families cope with unexpected needs or in times of hardship, providing a financial safety net (Amores Contreras 2015). Firewood, and a variety of fruits, for home consumption or sale, add to the diversified, low-risk strategy of smallholder farmers (Table 1).

Table 1. Tree products and value (USD, mean ± standard deviation)from trees on farms in El Tuma – La Dalia and Waslala municipalities,Nicaragua – Honduras Sentinel Landscape (NHSL), Nicaragua

Tree product	Tuma-La Dalia	Waslala	Pooled	p-value
Standing timber $(m^3 per ha)$	12 ± 7 a	19 ± 8 a	16	0.08
Value timber (USD per ha)	4,910 ± 1325 a	7,473 ± 1,554 a	6,192	0.08
Firewood (mg per ha)	11.1 ± 2.3 a	11.7 ± 2.8 a	11.4	0.8
Oranges (units per ha per year)	3,324 ± 475 b	5,468 ± 601 a	4,486	0.03
Other fruits (1) (units per ha per year)	5,997 ± 690 a	3,824 ± 486 b	4,910	0.03
Other fruits (2) (per kg per ha per year)	162 ± 45 b	314 ± 70 a	238	0.03

Adapted from Amores Contreras 2015

Note: Fruits (1) are fruit species (other than oranges) sold by unit. Fruits (2) are fruit species (other than oranges) sold by weight. Means with different letters in the same row are statistically different.

## 3.2 TonF for the environment


Trees on farms are also good for the environment, helping to conserve soil and water (Ilstedt et al. 2016), sequester atmospheric carbon (Griscom et al. 2017; Thapa et al. 2021; Zommer et al. 2014), and contribute to the conservation of threatened and ecologically valuable and wild biodiversity (Table 2).

Table 2. Bird species richness and abundance in a cattle-ranchinglandscape in the Nicaragua- Honduras Sentinel Landscape (NHSL),Catacamas, Honduras

Land use	Number of plots	Species richness	Abundance	% abundance
Forest	10	124	3,299	26.88
Forest fragments	24	115	1,468	11.96
Rustic <sup>2</sup> coffee plantations	4	153	2,616	21.32
Crop fields	20	130	4,190	34.14
Pastures	28	97	700	5.70
Total	86	209	12,273	100.00

Note: M= migratory, R=resident, T=transient

- 47 families
- 209 species / 759 [McKewy-Mejia M and Zelaya-Alberto CA (2005)]
- 28% of all bird species in Honduras
- 160 R (76.56%)
- 35 species M (16.75%)
- 12 species **R** + **M** (5.74%)
- 2 species T (0.96%)



<sup>&</sup>lt;sup>2</sup> This is coffee planted under heavily thinned natural forest.

TonF also help conserve agrobiodiversity by providing habitat and early colonization sites (Harvey and Haber 1998), connecting fragmented wild habitats, and providing steppingstones between protected areas in the agricultural landscape. Agroforestry systems (a formal conceptualization of the structure and ed shade canopy er cacao in Haiti. function of TonF) are among the most popular nature-based solutions recommended for both the conservation of biodiversity (Dobie et al. 2019) and coping with climate change (Figure 7).

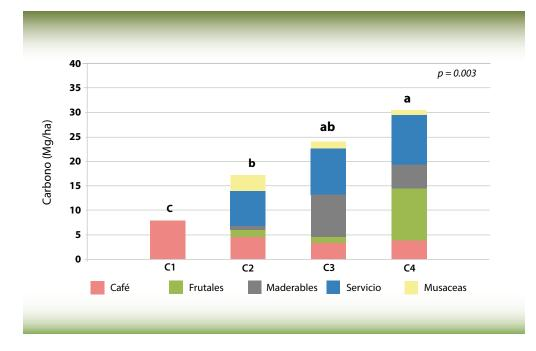


Figure 7. Carbon in aboveground biomass in open-sun (C1) and various types of coffee agroforestry systems (C2-C4), El Tuma – La Dalia and Rancho Grander municipalities, Nicaragua – Honduras Sentinel Landscape (NHSL), Matagalpa, Nicaragua

Adapted from Pinoargote et al. 2016; columns with the same letter are not statistically different



## 3.3 TonF: the invisible resource

The abundance of TonF and the important roles that they play in rural livelihoods and environmental management are increasingly being recognized (Yadav 2019; Schnell et al. 2015a; Thapa et al. 2021; Thomas et al. 2021; Bolyn et al. 2019). However, TonF are still largely absent from global initiatives (such as REDD+, FAO/FRA, UN conventions on biological diversity and on water) and in national agendas.

At the global level, 40% of non-Annex I countries<sup>3</sup> recommend agroforestry for adaptation or mitigation; however, few national policies show the contribution of agroforestry to the Agriculture, Forestry and Other Land Use (AFOLU) sector (Rosenstock et al. 2019). Suber et al. (2020) point out that despite the opportunity offered by tree-based farming practices (i.e. silvopastoral systems) to mitigate greenhouse gas emissions — and hence contribute to the targets of Nationally Determined Contributions (NDCs) and Nationally Appropriate Mitigation Actions (NAMAs) of all Latin American countries — there is still limited data/information about these practices in the field and therefore, they are not included in national monitoring, reporting and verification (MRV) systems. The extent of TonF is unknown in most

<sup>&</sup>lt;sup>3</sup> Non-Annex 1 countries under the Kyoto Protocol are developing countries that do not have legally binding emission reductions targets.

instances because trees on farms are generally not included in inventories of tree and forest resources (Perry et al. 2008; Sloan and Sayer 2015), although this is changing.

TonF are also missing from national agendas. For instance, TonF are poorly represented or superficially treated in the legal, institutional, policy and development frameworks of most countries. In addition, TonF are missing from the curricula of national universities, technical institutes, and farmer field schools. TonF information is rarely included in the training curricula of rural extension agents, and consequently is missing from their technical advice to farmers (Somarriba et al. 2017). TonF are also absent from most National Biodiversity Strategies and Action Plans (NBSAPs).

This invisibility of TonF, and their absence from legal, institutional, policy, development, educational and business frameworks, may be the main reason for the poor development of the value chains of farm tree products (notably, farm timber and fruits), and the suboptimal design and management of TonF on most farms. The unrealized potential of TonF production also reduces the impact of many sustainable rural development initiatives.

Section 4 illustrates how the joint efforts of FTA partners and other associated partners within the TonF project,<sup>4</sup> especially the CATIE-led component in Nicaragua and Honduras, contributed to realizing the potential of trees on farms along two major impact pathways.

<sup>&</sup>lt;sup>4</sup> The TonF project is funded by the German International Climate Initiative (IKI) and implemented by World Agroforestry (ICRAF), the Center for International Forestry Research (CIFOR), CATIE, the International Union for Conservation of Nature (IUCN), and the Leibniz University of Hannover.




## 4. Realizing the potential of TonF in Honduras and Nicaragua

# 4.1 Impact pathway 1: Linear tree features in Honduran cattle ranches

Cattle ranching is of paramount economic importance in Honduras. Recent estimates (Canu et al. 2018) include 1.5 million head of cattle, 2.9 million hectares (ha) of pastures (26% of the total land in Honduras, and 50% of all agricultural land), 53,000 farms, 250,000 people directly involved, 150,000 jobs (33% of all employment in the agriculture sector), and 13% of the country's agricultural GDP. On average, Honduran cattle ranches are 29 ha in size (although 46% of all farms are <5 ha in size), with 72% of the land dedicated to pasture, 15% to crop fields, and 13% to forests (ibid.). Cattle ranching contributes 9.46% of the country's total greenhouse gas (GHG) emissions and is the most important driver of deforestation, contributing to emissions related to land use, land-use change, and forestry (LULUCF). In 2015 the LULUCF sector accounted for 30% of Honduras's total GHG emissions (Canu et al. 2018).

The use of trees as fences to demarcate property and resource-rich areas began during the Neolithic Period (Hayward and Kerley 2009). Today, these "live fences" are conspicuous features on farms around the world (Harvey et



al. 2005). Cattle ranches in Honduras are no exception (Otárola et al. 1985). Live fences divide pastures and regulate the movement of animals; rotational grazing is one of the most important management practices to intensify cattle ranching. Live fences produce posts (to rehabilitate existing fences or create new ones), fodder, firewood, timber, fruits, habitat for wildlife and structural connectivity in the landscape (Harvey et al. 2005; Chacón and Harvey 2007). Live fences play an important role in landscape restoration, especially in restoring connectivity among forest fragments in agricultural landscapes (Francesconi et al. 2011). For more information about research work on forest and landscape restoration conducted within FTA, see FTA Highlight No.4 in this series (Guariguata et al. 2021).

Cattle ranchers in Catacamas, Honduras, can improve the productivity of their farm by effectively designing and managing their live fences (Figure 8).

An inventory of linear tree features in 25,000 ha in the Catacamas landscape (Figure 9) identified 10,239 fence segments spanning 1,730 km (linear density = 69.21 m/ha) and covering 6.36% of the land (Table 3). Live fences in cattle ranching landscapes in Costa Rica, Nicaragua and Guatemala have similar characteristics (Chacón and Harvey 2007; Harvey et al. 2005; Solis et al. 2019).

 Image: Constraint of the production of the production



Figure 8. A typical scenario in the Catacamas landscape, Honduras. Live fences are common features in valleys and hills in both pasture lands and crop fields.

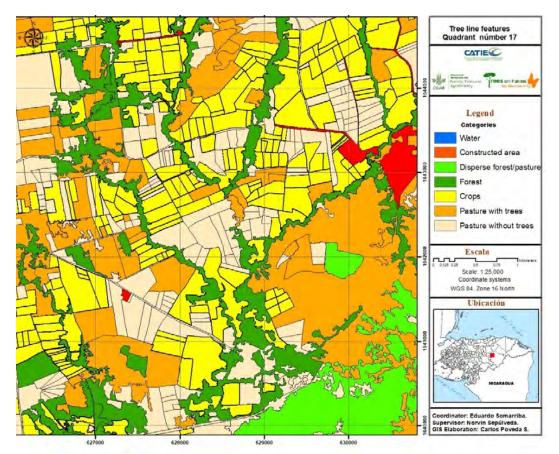


Figure 9. Tree line features in one (5 km x 5 km) sample quadrat in the Catacamas landscape, Olancho, Honduras.

The production potential of live fences is enormous. It has been shown that the timber yield from 1 km of live fence is equivalent to the yield of 1 ha (or more) of a pure, block, timber plantation (Somarriba et al. 1999). The potential for timber production from live fences in the 2.9 million ha of pastures in Honduras, with a linear density of 69.21 m/ha, is equivalent to 200,709 ha of pure, block, timber plantations. Fencing allows farmers to regulate grazing and thus to control pasture growth and animal yield. Fencing is expensive, but live fences are cheaper to establish than dead-post fences. Including live fences in national inventories and official data repositories can help governments develop policies and official reports and reinforce the private sector by supporting farmers and other value chain actors.

Nicaragua-Honduras Sentinel Landscape, Catacamas, Honduras				
Element	Length (m)	Cover (ha)	Linear density (m/ha)	Canopy cover (%)
Urban	49,057	2	1.96	0
Roads	26,368	3	1.05	0
Dead post fence	571,301	0	22.85	0
Live fence	902,837	1,014	36.11	4.06
Water course	154,870	521	6.19	2.08
Forest strip	3,886	15	0.16	0
Tree line	21,976	35	0.88	0
Total	1,730,295	1,590	69.21	6.36

 Table 3. Linear tree features in the agricultural landscape in the

 Nicaragua-Honduras Sentinel Landscape, Catacamas, Honduras

Source: Unpublished data, ongoing joint research by FTA and TonF project

Realizing the full potential of live fences requires innovations by farmers, government, the private sector and academia. Fortunately, well-designed innovations in live fences are likely to be adopted by cattle ranchers. Although cattle ranchers have a low tolerance for trees inside pastures, removing trees when canopy cover reaches 20%, they actively plant trees in live fences.

This joint FTA-TonF-CATIE effort provided science-based evidence of the extent, current value and potential of live fences to both government and the private sector in Honduras and facilitated the inclusion of live fences in a four-pronged approach:

- increased inclusion of live fences and other linear tree features (such as gallery forests)<sup>5</sup> in SIGMOF, the national information system on forests and tree resources;
- 2. inclusion of live fences in national reports of the Ministry of Environment and Natural Resources (the Biodiversity Directorate, or Dirección Nacional de Biodiversidad/DIBio) to UN conventions (biological diversity and climate change, and the Decade on Landscape Restoration), and national government reports;
- 3. introduction of farm-level innovations on live fences in the list of best practices supported by the livestock NAMA programme, to be implemented starting in 2022;
- 4. engagement with other projects and government initiatives to scale up innovations on live fences developed in the Catacamas landscape to other cattle ranching regions and sectors in Honduras.

<sup>&</sup>lt;sup>5</sup> A gallery forest is a forest that grows along a watercourse.

A theory of change for these developments is shown in Figure 10. For more information about theory of change conducted within FTA, see Highlight No. 17 in this series (Belcher et al. 2021). A group of FTA, TonF project and CATIE scientists, in close consultation with their academic counterparts (CATIE's graduate school, national universities, and research groups, notably Universidad Nacional de Agricultura and Universidad Zamorano) and with political support from leaders in the government and private sector, developed the methodologies and tools to scientifically assess the extent of forests, trees on farms, and bird biodiversity (as an indicator) in the Catacamas landscape. Live fences were assessed using remote sensing and drone-based methods and software specifically designed for this initiative, complemented by farm-level field inventories. Science-based biophysical knowledge — coupled with expert knowledge and a behavioural economic tool, COMMOD, an agent-based modeling environment (Étienne 2014) — was used to design innovations using participatory methods in live fences, to be included in the livestock NAMA initiative.



## FARMING

## NAMA-Livestock initiative include

- Zamorano University UNAG National University of Agriculture

- try of Agriculture, Directorate fo ce and Technology in Agriculture

- ak (BANPROVI) nk (BANRURAL) n for Developm

- istry of Agriculture and Livestock)

try of Forestry (ICF-SIGMOF) biente (DNCC and DIBIO) MORANO University

n<mark>entation in farms:</mark> ment CATIE-DEITSUR project ment CATIE-ABC (American Bird rvency) ment ICF-FENAGH

25

Figure 10. Elements of



Science-based results and information on tree stocks, biodiversity value, carbon storage and climate change mitigation, as well as agronomic and financial performance, were extensively communicated in a series of webinars, in targeted presentations to key groups of stakeholders (top government officials, technical staff, sectoral authorities and governance platforms, and academics) and at national conferences. A sustained effort to publish this research in policy briefs, technical documents and international journals was central to the communication strategy. Technical dialogue was accompanied by political dialogue with decision makers (ministries, vice-ministries, national directors; e.g. the Ministry of Environment and the national committee on biodiversity monitoring) to increase awareness of the importance of TonF and to create a more favourable mindset for the consideration of live fences in these groups' regular activities and reports.

The project specifically targeted the inclusion of TonF data from the pilot (Catacamas agricultural landscape, representing 2.9 million ha of pasturelands in Honduras) in the national information system on forests, biodiversity, and climate change (SIGMOF), and helped the National Institute for Conservation and Forest Development, Protected Areas, and Wildlife (ICF) staff to develop the software and code, modify the webpage,

and include the inventory, storage, retrieval and reporting of TonF in SIGMOF. Training key ICF staff and purchasing software licences were also supported. In parallel, the project team increased the dialogue with key staff of DIBio to include substantial, verifiable indicators of the contribution of TonF to biodiversity conservation in the pilot landscape in the directorate's national report to the UN Convention on Biological Diversity (CBD). Following success with DIBio, similar processes are now underway to include TonF-Catacamas in reporting to both the UN Framework Convention on Climate Change and the national forest landscape restoration programme.

However, including TonF in both SIGMOF and national reports to UN conventions is not sufficient to firmly place it on national agendas. The long-term involvement of the private sector is mandatory, especially cattle ranchers, the financial system, and the agro-industry. To this end, the project targeted the country's national platform for sustainable, low-carbon livestock production: Mesa Nacional de Ganadería Sostenible (MNGS). MNGS is the most important national-level negotiation and decision-making platform for the livestock sector and is embraced by the most important farmers' organizations: the national federation of farmers and cattle ranchers of Honduras (FENAGH) and the most important organization for the dairy sector (CAHLE); and by key financial institutions (FICOSA); the Ministry of Agriculture (SAG); the Ministry of Environment (MiAmbiente); the National Institute for Conservation and Forest Development, Protected Areas, and Wildlife (ICF); and academia.

MNGS, with the support of a technical team (led by CATIE and including Carbon Neutral, an international NGO) is leading the formulation of the NAMA livestock initiative, which is partially funded by Germany's NAMA facility. Central to the implementation of NAMA at the farm level is a list of best practices to be supported, both technically and financially, by the NAMA initiative

Feeding Gliricidia sepium leaves and twigs to cattle, Jamaica.

Photo by Eduardo Somarr



and the national banking system. The project team succeeded in including innovations on live fences in the list of best practices supported by the NAMA initiative and developed (with some components still under development) the knowledge base on promising live fence designs and management that would increase financial returns from livestock and tree products while conserving wild biodiversity, storing significant amounts of carbon in woody biomass, and reducing emissions and the carbon footprint of livestock farming in Honduras. On-farm innovations will be implemented on 1,200 farms in the next five years, and an additional 10,000 farmers are expected to adopt similar innovations, with support from the NAMA initiative and funding from national financial institutions.

The momentum generated by ICF and SIGMOF, the Ministry of Environment, and the livestock NAMA has motivated government officials and actors in other sectors (e.g. the national coffee institute, several other projects funded by international donors, and important NGOs in Honduras) to consider replicating the work conducted in the Catacamas landscape in other territories and agriculture subsectors. Replication of the work in the coffee-growing region and in the dry corridor in southern Honduras is currently under preparation.

# 4.2 Impact pathway 2: Optimal design in cocoa and coffee agroforestry systems

The use of shade trees in cocoa cultivation varies widely among producer countries (Table 4). Cocoa agroforestry systems are classified in at least six broad typologies (Somarriba and Lachenaud 2013) that reflect the management objectives of the farmer:

- open-sun cocoa (farmer interested only in producing cocoa);
- shade-only trees (mostly leguminous trees such as Erythrina spp., Gliricidia spp. or Albizia spp.);
- simple productive shade (e.g. cocoa-timber, cocoa-banana, cocoa-coconut, or cocoa-rubber);
- mixed, multistrata shade canopies;
- very complex systems such as the cabruca system (cocoa under thinned natural forest) in Brazil;
- successional agroforests

Table 1. Use of shade in cocoa cultivation					
Country	Cocoa	Cocoa			
	Area (ha)	Shade (%)	Sun (%)		
Brazil	720,053	93	7		
Cote d'Ivoire	2,851,084	26	74		
Indonesia	1,701,351	*	90+		
Ghana	1,683,765	25	75		
Ecuador	537,410	20	80		
Colombia	173,016	75	25		
Dominican Republic	152,261	100	*		
Peru	125,580	90+	*		
Venezuela	64,462	90+	*		
Mexico	58,734	90+	*		
Haiti	26,975	100	0		
Nicaragua	9,310	90+	*		
Guatemala	4,333	90+	*		
Costa Rica	4,000	100	_		
Honduras	1,889	90+	*		
El Salvador	941	85	15		

## Table 4. Use of shade in cocoa cultivation

Adapted from Somarriba and López-Sampson 2018; Note: \* = some uncertainty re data



Most cocoa agroforestry systems on smallholder farms are suboptimal in design and management. Poor silvicultural management, improper spacing and planting patterns, low yields of tree products, poor links of tree products to markets, and other socioeconomic constraints (e.g. poor legal and policy frameworks, lack of availability of funding, cultural values, etc.) are commonplace in coffee and cocoa farming. The reasons for this are poorly understood. A large fraction of on-farm fruit production is lost to rot, and most farm timber is traded illegally, reducing financial returns to farmers. For farmers to take full advantage of their coffee and cocoa agroforestry systems they need to improve and redesign the management of their shade canopies. However, most farmers lack the necessary knowledge of agroforestry design and management.

In a study in Bolivia (Ortíz-González 2006), farmers were asked 18 questions on factors that bear on the decision-making process regarding shade canopy design. Each question had one "right" answer. The study showed that more than 80% of farmers gave right answers to only 2 of the 18 questions; 28% gave the right answers to five questions; and less than 50% of farmers gave the right answers to 11 of the 18 questions (ibid.). This means that farmers (and extension agents alike) fail in shade canopy design (Figure 11). Similar results were found for cocoa farmers in Waslala, Nicaragua (Silva et al. 2013), and coffee farmers in Costa Rica (Linkimer 2001) and Mexico (Yepez-Pacheco 2001).

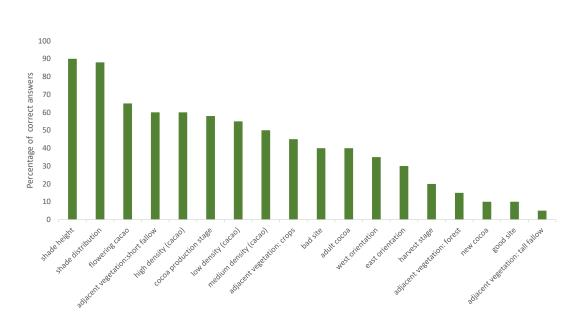


Figure 11. Percentage of cocoa farmers in Alto Beni, Bolivia, who gave the right answer to critical questions influencing decisions on the selection of the best shade level in a cocoa farm.

Adapted from Ortíz-González (2006)

The central goal was optimizing the design of the coffee or cocoa shade canopy to meet farmers' production priorities. Success in achieving this goal can increase the prominence of coffee and cocoa agroforestry systems in farmers' livelihood strategies and in global initiatives addressing climate change, biodiversity loss and degradation of natural resources (e.g. water and soil). The use of shade in coffee and cocoa cultivation is at risk due to both the current wave of crop intensification to achieve higher yields and the replacement of coffee and cocoa by other less ecologically friendly but more profitable crops (Harvey et al. 2021; Orozco-Aguilar et al. 2021; Somarriba and López-Sampson 2018).

Optimal design of a cocoa agroforestry system must incorporate biophysical as well as socioeconomic considerations. From a biophysical point of view, optimum agroforestry design requires the analysis of interactions and trade-offs between the various objectives



of the farmer's coffee/cocoa agroforestry system. Designing optimal shade canopies in coffee/cocoa agroforestry is a complex process (Somarriba et al. 2018). Research is underway on the mathematical optimization of an idealized coffee/cocoa agroforestry system (Figure 12). To achieve optimal design farmers must select the right species, tree population densities, planting arrangements, and management (e.g. crown pruning, thinning, filling gaps due to missing plants, etc.) to "fill up" the area containing the shade canopy. The shade canopy is a three-dimensional volume, not a two-dimensional shape on the ground (Somarriba et al. 2018). A more comprehensive approach to shade canopy design should include socioeconomic factors (e.g. labour requirements and availability). More research is needed to understand how socioeconomic variables interact with biophysical factors to determine the optimal design and management of a cocoa agroforestry system.

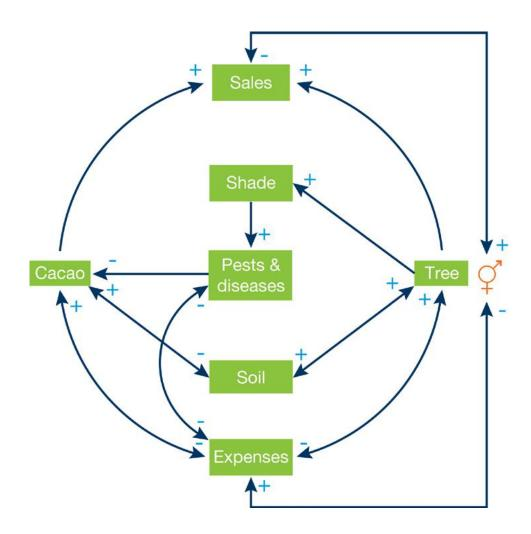


Figure 12. A schematic depiction of the components and interactions between components in an idealized cocoa agroforestry system model.

Trees are bigger and taller than coffee and cocoa plants, and tree crowns, in their privileged position, are the first to capture solar radiation, depriving the leaves of the crop in the understorey of light. Shading is a central interaction between trees and crops in coffee/cocoa agroforestry systems. There is no single recipe for the ideal shade canopy. A four-step methodology has been developed to systematically decide on the best course of action to achieve optimal shade (Somarriba et al. 2018). In this methodology, farmers (and extension agents) systematically evaluate almost 30 key variables (Table 5).

Step	Action	Variables			
1	Determine farmer's objectives	Products			
		Services			
2	Evaluate status of	Self-shading: age, spacing, variety, pruning			
	plantation	Crop phenology status: flushing, flowering, fruit filling, fruit ripening			
3	Evaluate site	Soil fertility level			
	conditions	Soil water availability			
		Latitude			
		Slope and exposure			
		Lateral shading: nearby vegetation and hills			
		Wind			
		Cloudiness			
4	Evaluate shade trees	Crown characteristics: height, diameter, porosity, monthly leaf fall pattern			
		Canopy cover spatial homogeneity			
		Use and value			
		Botanical composition			
		Stand density: basal area, population density, stem diameter frequency distribution			

**Table 5.** Elements of the four-step methodology for the analysis of the best shade for a coffee/cocoa plantation

To evaluate the shade patterns of any shade canopy design, Somarriba et al. 2020 developed ShadeMotion,<sup>6</sup> a free software application that calculates the number of hours of shade that accumulate in each point (cell) of a plot due to the presence of any number of trees, with crowns of different shapes and sizes, anywhere on Earth. The software produces visual representations of the shade projected by the trees when they block the sun's rays, based on geometrical considerations and taking advantage of the accuracy of the formulas that determine the position of the sun at any time of the year and

<sup>&</sup>lt;sup>6</sup> www.shademotion.net.

in any place on Earth (Figure 13). This software allows users to simulate the entire life cycle of an agroforestry plantation (including changes in the populations and dimensions of the trees due to natural growth or pruning). It has a good 3-D visualization module, and offers new results and summaries of shade data (Somarriba et al. 2020).




Figure 13. ShadeMotion software

Recognizing and counting trees in agricultural landscapes using remote sensing techniques and automated post-processing is becoming a common feature of tree measurement and tree inventory (Åkerblom et al. 2017). To aid in the analysis and redesign of coffee/cocoa shade canopies the project team developed TonFanalizer,<sup>7</sup> a tool that analyzes and extracts information on tree/vegetation cover derived from satellite images or images acquired using a remotely piloted aircraft system (RPAS). The tool is a software-based application that analyzes and extracts information on orthomosaic<sup>8</sup> tree/ vegetation cover and digital elevation models in a simple and agile way (Arriola-Valverde et al. 2021a, 2021b; Rimolo-Donadío et al. 2021). It can handle raster and vector layers of different land uses with resolutions up to 1-cm pixels, with the aim of facilitating the analysis of high-resolution RPAS

<sup>8</sup> An orthomosaic is a large, extremely detailed image with high detail level obtained by combining many smaller images, called "ortophotos."

<sup>&</sup>lt;sup>7</sup> https://gitlab.com/tonfanalyzer/tonf\_analyzer.

imagery. It is capable of computing RGB indices, recognizing crown shape, inspecting elevation models, extracting distances, areas, and estimating tree locations. The results can be exported as text-based, raster or vector files, which allows the calculation of RGB indices and extraction of tree heights and tree crown dimensions, as well as automatic tree detection using machine-learning techniques. The exported information is easy to interpret and use with other software tools (Figure 14).



Figure 14. TonFanalyzer, a drone-based tool to assess tree stands in cocoa agroforestry systems


High-resolution images from drones are used to generate the input data required to run a ShadeMotion simulation. The combination of TonFanalyzer with ShadeMotion is currently being used in farmer field schools in Honduras to redesign and optimize existing suboptimal cocoa shade canopies in a visual, realistic and participatory manner with cocoa farmers. Trees on Farms to Improve Livelihoods and the Environment



# **5.**Conclusions and recommendations

FTA's and the German International Climate Initiative's TonF researchin-development project in the Nicaragua-Honduras Sentinel Landscape provided science-based evidence on the extent of trees in live fences and other tree linear features on cattle ranches and on their value to both livelihoods and the environment in Catacamas, Honduras. Engagement with key political and technical partners in government institutions (Ministry of Environment, and Ministry of Forestry/ICF), and with leaders in the livestock private sector, allowed the project to increase the inclusion of trees on farms (TonF) in the national information system on forests and tree resources in Honduras (SIGMOF) and convinced the Ministry of Environment and Natural Resources to include TonF in its national report to the UN Convention on Biological Diversity (CBD), emphasizing the role of TonF in the country's strategy for biodiversity conservation. Project team members supported negotiations with the private sector and succeeded in including innovations in live fences in the portfolio of technologies to be supported (both technically and financially) by the livestock NAMA initiative. Other Honduran stakeholders have shown their willingness to replicate the work conducted in Catacamas in other regions and production sectors (e.g. coffee and staple crops such as maize and beans). Scaling up the work in Catamacas will foster the intent of DIBio to use TonF as a sound strategy for the conservation of biodiversity in agricultural landscapes. The role of TonF in addressing climate change and forest landscape restoration programs is also being considered by the Honduran government.

Most agroforestry systems on farm are suboptimal in design and yield, limiting their potential to improve livelihoods and provide ecosystem services. The work on this project provided new concepts, models and tools to optimize the design and management of cocoa and coffee agroforestry systems. These concepts, models and tools are applicable to other agroforestry systems as well. More effort is needed to test these tools in a range of biophysical and cultural contexts. Special attention should be given to including the new



knowledge and tools in the university curricula (faculties of agronomy, animal production, forestry, agricultural economics, etc.), in the messages delivered by extension agents, and in farmer field schools.

To increase the visibility of TonF and to optimize the design and management of existing agroforestry systems on farms, several actions should be taken:

#### Farmers:

• Extension agents should aim to create a culture among farmers to consider TonF as crops

#### Policymakers

- Design and enforce supportive legislation (e.g. on tenure rights), policies and financial mechanisms to stimulate farmers to plant, tend and use/sell trees on their farms
- Simplify regulations and procedures to harvest, transport and use farm timber

#### Value chain actors

- Support certification schemes that promote the use of trees in agroforestry ٠ systems (e.g. bird friendly, sustainable, timber trees planted on the farm, etc.)
- Improve the value chains of fruit, timber and other tree products from ٠ trees on farms
- Certify farm production and increase family income through payment for ٠ the ecosystem services rendered by TonF

#### Academia

- Develop sustainable intensification approaches that preserve trees in the shade canopy
- Include trees on farms in the curricula of universities, extension agencies • and farmer field schools



## References

Agrawal A, Cashore B, Hardin R, Shepherd G, Benson C and Miller D. 2013. *Economic* contributions of forests: Present and Future. Background paper prepared for the United Nations Forum on Forests. https://www.un.org/esa/forests/wp-content/uploads/2014/12/AHEG2\_Econ\_Dev\_Agrawal.pdf.

Åkerblom M, Raumonen, P, Mäkipää R and Kaasalainen M. 2017. Automatic tree species recognition with quantitative structure models. *Remote Sensing of Environment* 191:1–12. https://doi.org/10.1016/j.rse.2016.12.002.

Almendarez E, Orozco-Aguilar L and López A. 2013. Existencias de especies maderables y frutales en fincas de Waslala, Nicaragua. *Agroforestería en las Américas* 49:68–77. https://repositorio.catie.ac.cr/handle/11554/6299.

Amores Contreras FM. 2015. Contribución de los árboles en finca a los medios de vida de familias rurales en dos sitios contrastantes de Nicaragua. Magister Scientiae, CATIE, Turrialba, Costa Rica. https://repositorio.catie.ac.cr/handle/11554/8470.

Arriola-Valverde S, López-Rojas S and López-Sampson A. 2021a. *TreesOnFarms Analyzer: Análisis de coberturas en ortomapas y modelos de elevación digital*. Serie Técnica Informe Técnico No. 428, Turrialba, Costa Rica: CATIE. https://repositorio.catie.ac.cr/ handle/11554/11402.

Arriola-Valverde S, Rimolo-Donadio R, López-Sampson A, Sepúlveda N and Somarriba E. 2021b. *Clasificación y Detección Automática con eCognition para el análisis de coberturas en ortomapas y modelos de elevación digital*. Serie Técnica Informe Técnico No. 424. Turrialba, Costa Rica: CATIE. https://hdl.handle.net/11554/11391.

Baffetta F, Corona P and Fattorini L. 2011. Assessing the attributes of scattered trees outside the forest by a multi-phase sampling strategy. *Forestry* 84(3):315–325. https://doi.org/10.1093/forestry/cpr015.

Belcher BM, Coccia F, Rouge J-C and Gotor E. 2021. *Monitoring, Evaluation, Learning and Impact Assessment.* FTA Highlights of a Decade 2011–2021 series. Highlight No. 17. Bogor, Indonesia: The CGIAR Research Program on Forests, Trees and Agroforestry (FTA). https://doi/org/10.17528/CIFOR/008227.

Bolyn C, Lejeune P, Michez A and Latte N . 2019. Automated classification of Trees outside Forest for supporting operational management in rural landscapes. *Remote Sensing* 11(10):1146. https://doi.org/10.3390/rs11101146.

Brandt M, Tucker CJ, Kariryaa A, Rasmussen K, Abel C, Small J, Chave J, Rasmussen LV, Hiernaux P, Diouf AA, et al. 2020. An unexpectedly large count of trees in the West African Sahara and Sahel. *Nature* 587(7832):78–82. https://doi.org/10.1038/s41586-020-2824-5. Canu FA, Wretlind PH, Audia I, Tobar D and Andrade HJ. 2018. *NAMA for a low carbon and climate resilient livestock sector in Honduras*. NCF, UNEP DTU, CATIE. https://orbit.dtu. dk/en/publications/nama-for-a-low-carbon-and-climate-resilient-livestock-sector-in-h.

Cerda R, Deheuvels O, Calvache D, Niehaus L, Saenz Y, Kent J, Vilchez S, Villota A, Martinez C and Somarriba E. 2014. Contribution of cocoa agroforestry systems to family income and domestic consumption: looking toward intensification. *Agroforestry Systems* 88:957–981. https://doi.org/10.1007/s10457-014-9691-8.

Chacón M and Harvey C. 2008. Contribuciones de las cercas vivas a la estructura y conectividad de un paisaje fragmentado en Rio Frio, Costa Rica. *In* Harvey CA and Sáenz JC. eds. *Evaluación y conservación de biodiversidad en paisajes fragmentados de Mesoamérica*. Heredia: Editorial INBIO, 225–248. https://www.researchgate.net/publication/325128543\_Contribuciones\_de\_las\_cercas\_vivas\_a\_la\_estructura\_y\_conectividad\_de\_un\_paisaje\_fragmentado\_Rio\_Frio\_Costa\_Rica.

de Foresta H. 2017. Where are the trees outside forests in Brazil? *Pesquisa Florestal Brasileira* 37(91):393–401. https://doi.org/10.4336/2017.pfb.37.91.1390.

de Foresta H, Somarriba E, Temu A, Boulanger D, Feuilly H and Gauthier M. 2013. *Towards the assessment of trees outside forests*. Resources Assessment Working Paper 183. Rome: FAO. https://www.fao.org/3/aq071e/aq071e00.htm.

Dewees P. 2013. Bosques, árboles y hogares resilientes. *Unasylva* 241(64):46–53. https://www.fao.org/3/i3482s/i3482s06.pdf.

Dobie P, Zinngrebe Y, Vidal A, Gassner A and Kumar C. 2019. *Trees on farms as a nature-based solution for biodiversity conservation in agricultural landscapes. Policy considerations and proposed indicators focused on trees on farms for an enhanced new Aichi Biodiversity Target 7*. Nairobi: ICRAF. https://www.worldagroforestry.org/publication/trees-farms-nature-based-solution-biodiversity-conservation-agricultural-landscapes.

Étienne MC. ed. 2014. Companion modelling: A participatory approach to support sustainable development. Versailles: Editions Quae. https://doi.org/10.1007/978-94-017-8557-0.

Francesconi W, Montagnini F and Ibrahim M. 2011. Living fences as linear extensions of forest remnants: A strategy for restoration of connectivity in agricultural landscapes. *In* Montagnini F and Finney C. eds. *Restoring degraded landscapes with native species in Latin America*. New York: Nova Science Publishers, 115–126. https://www.researchgate.net/publication/259841126\_Living\_Fences\_as\_Linear\_Extensions\_of\_Forest\_Remnants\_A\_Strategy\_for\_Restoration\_of\_Connectivity\_in\_Agricultural\_Landscapes.

Griscom BW, Adams J, Ellis PW, Houghton RA, Lomax G, Miteva DA, Schlesinger WH, Shoch D, Siikamäki JV, Smith P, et al. 2017. Natural climate solutions. *PNAS* 114(44):11645–11650. https://doi.org/10.1073/pnas.1710465114.

Guariguata MR, Atmadja S, Baral H, Boissière M, Brady M, Chomba S, Cronkleton P, Djoudi H, Duchelle A, Duguma LA, et al. 2021. *Forest and Landscape Restoration*. FTA Highlights of a Decade 2011–2021 series. Highlight No.4. Bogor, Indonesia: The CGIAR Research Program on Forests, Trees and Agroforestry (FTA). https://doi.org/10.17528/cifor/008214.

Harvey CA and Haber WA. 1998. Remnant trees and the conservation of biodiversity in Costa Rican pastures. *Agroforestry Systems* 44(1):37–68. https://doi.org/10.1023/A:1006122211692.

Harvey CA, Villanueva C, Villacís J, Chacón M, Muñoz D, López M, Ibrahim M, Gómez R, Taylor R, Martinez J, et al. 2005. Contribution of live fences to the ecological integrity of agricultural landscapes. *Agriculture, Ecosystems & Environment* 111:200–230. https://doi.org/10.1016/j.agee.2005.06.011.

Hayward MW and Kerley GIH. 2009. Fencing for conservation: Restriction of evolutionary potential or a riposte to threatening processes? *Biological Conservation* 142:1–13. https://doi.org/10.1016/j.biocon.2008.09.022.

Ilstedt U, Bargués Tobella A, Bazié HR, Bayala J, Verbeeten E, Nyberg G, Sanou J, Benegas L, Murdiyarso D, Laudon H et al. 2016. Intermediate tree cover can maximize groundwater recharge in the seasonally dry tropics. *Scientific Reports* 6:21930. https://doi.org/10.1038/srep21930.

Jezeer RE, Santos MJ, Boot RGA, Junginger M and Verweij PA. 2018. Effects of shade and input management on economic performance of small-scale Peruvian coffee systems. *Agricultural Systems* 162:179–190. https://doi.org/10.1016/j.agsy.2018.01.014.

Jezeer RE, Verweij PA, Santos MJ and Boot RGA. 2017. Shaded coffee and cocoa – double dividend for biodiversity and small-scale farmers. *Ecological Economics* 140:136–145. http://dx.doi.org/10.1016/j.ecolecon.2017.04.019.

Kattenborn T, Leitloff J, Schiefer F and Hinz S. 2021. Review on Convolutional Neural Networks (CNN) in vegetation remote sensing. *ISPRS Journal of Photogrammetry and Remote Sensing* 173:24–49. https://doi.org/10.1016/j.isprsjprs.2020.12.010.

Kumar M, Kumar R, Bishnoi P, Sihag V, Bishnoi R, Rani S, Sindhu P, Budhwar S, Kumar P, Sharma S, et al. 2021. A geo-spatial approach to assess Trees outside Forest (ToF) in Haryana State, India. *Land Degradation & Development* 132(13):3588–3597. https://doi.org/10.1002/ldr.3960.

Liknes GC, Perry CH and Meneguzzo DM. 2010. Assessing tree cover in agricultural landscapes using high-resolution aerial imagery. *Journal of Terrestrial Observation* 2(1):38–55. https://www.fs.usda.gov/treesearch/pubs/34796.

Linkimer M. 2001. Árboles nativos para diversificar cafetales en la zona Atlántica de Costa Rica. [MSc thesis]. Turrialba, Costa Rica: CATIE. https://repositorio.catie.ac.cr/handle/11554/5799.

McKewy-Mejía M and Zelaya-Alberto CA. 2005. *Honduras birding paradise: checklist*. Tegucigalpa, Honduras: Asociación Hondureña de Ornitología (ASHO). https://avesdehonduras.files.wordpress.com/2015/11/honduras-birding-paradise-the-checklist-asho.pdf

Orozco-Aguilar L, López-Sampson A, Leandro ME, Robiglio V, Reyes M, Bordeaux M, Sepulveda N and Somarriba E. 2021. Elucidating pathways and discourses linking cocoa cultivation to deforestation, reforestation and tree cover change in Nicaragua and Peru. *Frontiers in Sustainable Food Systems*. https://doi.org/10.3389/fsufs.2021.635779.

Ortíz-González M. 2006. Conocimiento local y decisiones de los productores de Alto Beni, Bolivia sobre el diseño y manejo de la sombra en sus cacaotales. [MSc thesis]. Turrialba, Costa Rica: CATIE http://hdl.handle.net/11554/909.

Otárola A, Martínez H and Ordoñez R. 1985. *Manejo y producción de cercas vivas de Gliricidia sepium en el noroeste de Honduras*. CATIE/COHDEFOR, Tegucigalpa, Honduras. https://repositorio.catie.ac.cr/handle/11554/9974.

Perry CH, Woodall CW, Liknes GC and Schoeneberger MM. 2008. *Filling the gap: improving estimates of working tree resources in agricultural landscapes*. Agroforestry Systems 75(1):91–101. https://doi.org/10.1007/s10457-008-9125-6.

Pinoargote M, Cerda R, Mercado L, Aguilar A, Barrios M and Somarriba E. 2016. Carbon stocks, net cash flow and family benefits from four small coffee plantation types in Nicaragua. *Forests, Trees and Livelihoods* 26(3):183–198. https://doi.org/10.1080/14728028.2016.1268544.

Rimolo Donadio R, Arriola Valverde S, Umaña Soto J, López-Sampson A, Sepúlveda N, Villalobos Avellán LC, Monge Mora JC and Somarriba E. 2021. *Fotogrametría digital con sistemas aéreos no tripulados para el análisis de sistemas agroforestales: Tutorial*. Serie Técnica, Informe Técnico No. 423. Turrialba, Costa Rica: CATIE. https://repositorio.catie.ac.cr/handle/11554/11381.

Rosenstock, TS, Wilkes A, Jallo C, Namoi N, Bulusu M, Suber M, Mboi D, Mulia R, Simelton E, Richards M et al. 2019. Making trees count: Measurement and reporting of agroforestry in UNFCCC national communications of non-Annex I countries. *Agriculture, Ecosystems and Environment* 284:106569. https://doi.org/10.1016/j.agee.2019.106569.

Ruf FO. 2011. The myth of complex cocoa agroforests: The case of Ghana. *Human Ecology* 39:373–388. https://doi.org/10.1007/s10745-011-9392-0.

Sáenz-Tijerino YI. 2012. Aporte del cacaotal en la economía y nutrición familiar en Waslala, Nicaragua. [MSc thesis]. Turrialba, Costa Rica: CATIE. https://repositorio.catie.ac.cr/handle/11554/8000. Schnell S, Altrell D, Ståhl G and Kleinn C. 2015a. The contribution of trees outside forests to national tree biomass and carbon stocks — a comparative study across three continents. *Environmental Monitoring and Assessment* 187(1):4197. https://doi.org/10.1007/s10661-014-4197-4.

Schnell S, Kleinn C and Stahl G. 2015b. Monitoring trees outside forests: a review. *Environmental Monitoring and Assessment* 187(9):600. https://doi.org/10.1007/s10661-015-4817-7.

Sepúlveda N, Vågen T-G, Winowiecki LA, Ordoñez J, Chiputwa B, Makui P, Somarriba E and López-Sampson A. 2020. *Sentinel Landscape stocktaking pilot study: Report Nicaragua-Honduras*. Working Paper 2. Bogor, Indonesia: The CGIAR Research Program on Forests, Trees and Agroforestry (FTA). https://doi.org/10.17528/cifor/007537.

Silva C, Orozco-Aguilar L, Rayment M and Somarriba E. 2013. Conocimiento local sobre los atributos deseables de los árboles y el manejo del dosel de sombra en los cacaotales de Waslala, Nicaragua. *Agroforestería en las Américas* 49:51–60. https://repositorio.catie.ac.cr/handle/11554/5944.

Sloan S and Sayer JA. 2015. Forest Resources Assessment of 2015 shows positive global trends but forest loss and degradation persist in poor tropical countries. Forest *Ecology and Management* 352 (Supplement C):134–145. https://doi.org/10.1016/j.foreco.2015.06.013.

Solis J, Villanueva C, Detlefsen G, Brenes C and Vilchez S. 2019. Tree cover on cattle farms in the southeast region of Guatemala. *American Journal of Agriculture and Forestry* 7(2):66–77. https://doi.org/10.11648/j.ajaf.20190702.14.

Somarriba E. 2011. The population dynamics and productivity of *Acacia pennatula* in the pasturelands of the Nature Reserve Mesas de Moropotente, Estelí, Nicaragua. *Agroforestry Systems* 84(1):1–9. https://doi.org/10.1007/s10457-011-9447-7.

Somarriba E and Beer J. 2010. Productivity of *Theobroma cacao* agroforestry systems with timber or legume service shade trees. *Agroforestry Systems* 81(2):109–121. https://doi.org/10.1007/s10457-010-9364-1.

Somarriba E and Lachenaud PH. 2013. Successional cocoa agroforests of the Amazon– Orinoco–Guiana shield. *Forest Trees and Livelihoods* 22(1):51–59. https://doi.org/10.1080/14728028.2013.770316.

Somarriba E and López-Sampson A. 2018. Coffee and cocoa agroforestry systems: pathways to deforestation, reforestation and tree cover change. Washington, DC: World Bank. https://doi.org/10.13140/RG.2.2.29700.78724.

Somarriba E, Beer J, Morataya R, Calvo G. 1999. Linderos de Tectona grandis L.F. en el trópico húmedo de Costa Rica y Panamá. *Revista Forestal Centroamericana* 28:15–21. https://www.researchgate.net/publication/324164801\_Linderos\_de\_Tectona\_grandis\_LF\_en\_el\_tropico\_humedo\_de\_Costa\_Rica\_y\_Panama. Somarriba E, Carreño-Rocabado G, Amores FM, Caicedo W, Oblitas Gillés de Peliche S, Cerda R and Ordoñez JC. 2017. Trees on farms for livelihoods, conservation and biodiversity and carbon storage: Evidence from Nicaragua on this invisible resource. *In* Montagninni F. ed. *Integrating landscapes: Agroforestry for biodiversity conservation and food sovereignty.* Springer, 369–393. https://doi.org/10.1007/978-3-319-69371-2\_15.

Somarriba E, Orozco-Aguilar L, Cerda R and López-Sampson A. 2018. Analysis and design of the shade canopy of cocoa-based agroforestry systems. *In* Umaharan P. ed. *Achieving sustainable cultivation of cocoa*. Cambridge, UK: Burleigh Dodds Science Publishing, 1–31. http://dx.doi.org/10.19103/AS.2017.0021.29.

Somarriba E, Sepúlveda N, Ayerdis JR, Cornelius J and Retamal R. 2016. *Futales y maderables en patios y fincas de la zona de Los Pueblos, Nicaragua*. Serie Técnica. Informe Técnico No. 404. Turrialba, Costa Rica: CATIE. https://www.worldagroforestry.org/publication/frutales-y-maderables-en-patios-y-fincas-de-la-zona-de-los-pueblos-nicaragua.

Somarriba E, Zamora R, Barrantes J, Malek M, Vargas E, Sinclair F and Quesada F. 2020. *ShadeMotion: the analysis of tree shade patterns*. Tutorial Serie técnica. Manual técnico No. 145. Turrialba, Costa Rica: CATIE. https://repositorio.catie.ac.cr/handle/11554/11438.

Suber M, Arango J, Torres C and Rosenstock T. 2020. *La importancia de los árboles*. Rendición de cuentas sobre las contribuciones de los sistemas silvopastoriles a los inventarios nacionales de GEI Políticas en Síntesis No. 47. Cali, Colombia: Alianza de Bioversity International y el Centro Internacional de Agricultura Tropical (CIAT). https://worldagroforestry.org/publication/la-importancia-de-los-arboles.

Thapa B, Bolakhe S and Pokhrel B. 2021. Trees outside forest: Carbon stock and socioeconomic contribution. *American Journal of Environmental and Resource Economics* 6(1):16–22. https://doi.org/10.11648/j.ajere.20210601.13.

Thomas N, Baltezar P, Lagomasino D, Stovall A, Iqbal Z and Fatoyinbo L. 2021. Trees outside forests are an underestimated resource in a country with low forest cover. *Nature Scientific Reports* 11:7919. https://doi.org/10.1038/s41598-021-86944-2.

Wani AA, Mehraj B, Masoodi TH, Gatoo AA and Mugloo JA. 2020. Assessment of trees outside forests (TOF) with emphasis on agroforestry systems. *In* Dagar JC, Gupta SR and Teketay D. coords. *Agroforestry for Degraded Landscapes*. Vol. 2. Springer, 87–107. https://www.worldcat.org/title/agroforestry-for-degraded-landscapes-recent-advances-and-emerging-challenges-vol1/oclc/1199127114.

Yadav Y. 2019. Dynamics of land use land cover change and mapping of tree outside forest (TOF) in Terai, Nepal. *International Journal of Environmental Sciences and Natural Resources* 19(1). https://doi.org/10.19080/ijesnr.2019.19.556002.

Yepez-Pacheco C. 2001. Selección de árboles para sombra en cafetales diversificados de Chiapas, México. [MSc thesis]. Turrialba, Costa Rica: CATIE. https://repositorio.catie.ac.cr/handle/11554/5527.

Zomer RJ, Trabucco A, Coe R and Place F. 2009. *Trees on farm: analysis of global extent and geographical patterns of agroforestry*. ICRAF Working Paper. Bogor, Indonesia: ICRAF. https://doi.org/10.5716/wp16263.pdf.

Zomer RJ, Trabucco A, Coe R, Place F, van Noordwijk M and Xu J. 2014. *Trees on farms: an update and reanalysis of agroforestry global extent and socioecological characteristics.* ICRAF Working Paper 179. Bogor, Indonesia: ICRAF. http://apps.worldagroforestry.org/downloads/Publications/PDFS/WP14064.pdf.

### The FTA Highlights series

- 1. Introduction: Ten Years of Forests, Trees and Agroforestry Research in Partnership for Sustainable Development
- 2. Tree Seed and Seedling Systems for Resilience and Productivity
- 3. Conservation of Tree Biodiversity and Sustainable Forest Management
- 4. Forest and Landscape Restoration
- 5. Food Security and Nutrition
- 6. Wild Meat
- 7. Trees on Farms to Improve Livelihoods and the Environment
- 8. Biomass, Bioenergy and Biomaterials
- 9. Improving Rural Livelihoods through Supporting Local Innovation at Scale
- 10. Sustainable Value Chains, Finance and Investment in Forestry and Tree Commodities
- 11. REDD+: Combating Climate Change with Forest Science
- 12. Adaptation to Climate Change with Forests, Trees and Agroforestry
- 13. Multifunctional Landscapes for Sustainable Development
- 14. Governing Forests, Trees and Agroforestry for Delivering on the SDGs
- 15. Advancing Gender Equality and Social Inclusion
- 16. Capacity Development
- 17. Monitoring, Evaluation, Learning and Impact Assessment
- 18. The Way Forward

This list represents the order of the volumes in the series and not the time sequence of publication.

FTA HIGHLIGHTS OF A DECADE

## Trees on Farms to Improve Livelihoods and the Environment

Over the last decade, the CGIAR Program on Forests, Trees and Agroforestry (FTA) has undertaken innovative basic and applied research across different scientific disciplines on the importance of trees on farms (TonF) to farmers' livelihoods and to the environment. The goal was to support the inclusion of TonF in reporting systems and development programs, and to develop the knowledge base and science tools needed to optimize agroforestry systems. This publication presents key FTA outputs on trees on farms from 2011 to 2021.



DOI: 10.17528/cifor/008217

This is No. 7 of the FTA Highlights of a Decade Series. Published volumes are indicated below. Other volumes forthcoming.





RESEARCH PROGRAM ON Forests, Trees and Agroforestry